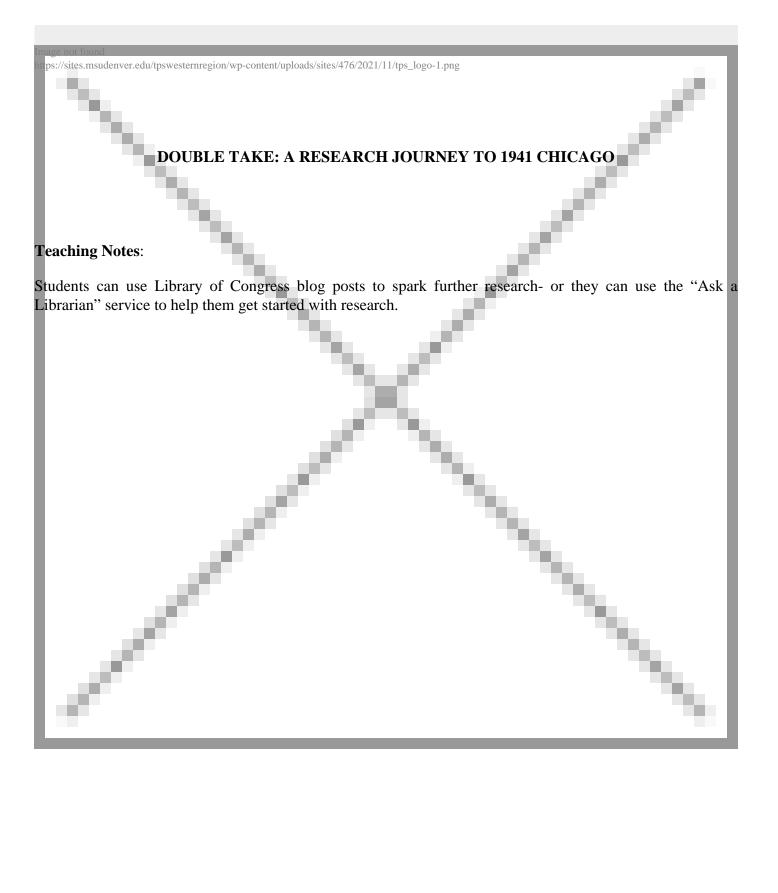
#### ALBUM THE SOUTH SIDE OF CHICAGO - TIPS FOR PHOTO MAPPING RESEARCH JOURNEY

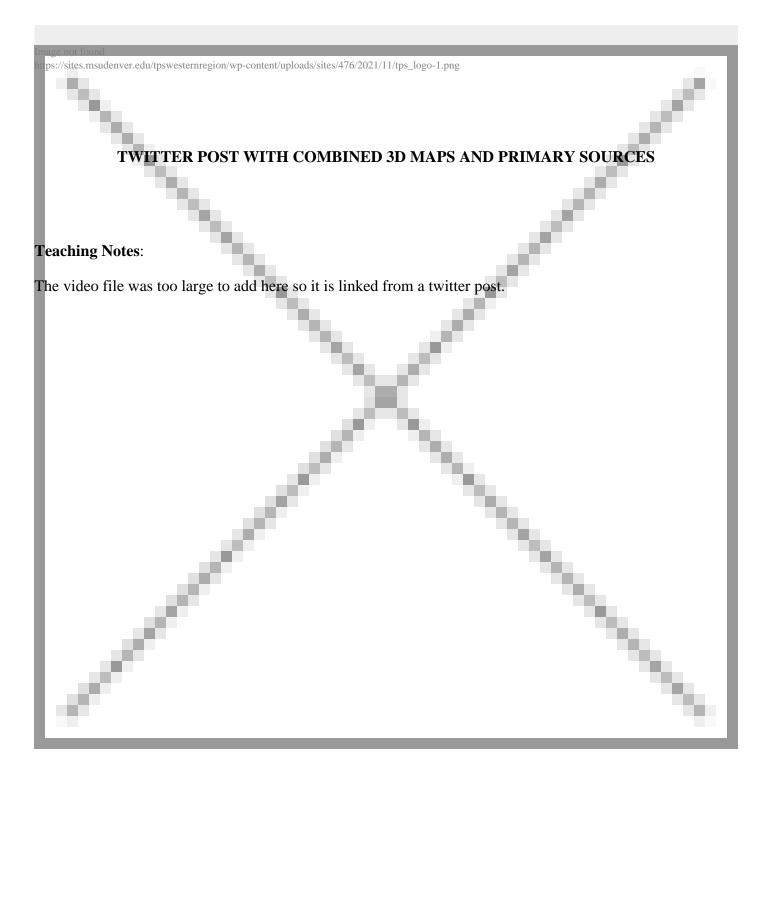
## **Album Description**

An album is a great place to combine screen shots from 3D maps, photo research, media creations and primary sources to uncover the history of a community. This album is based on a blog post in *Picture This Double Take: A Research Journey to 1941 Chicago* (thanks to Kristi Finefield). It is a follow up on a TPS discussion post: https://tpsteachersnetwork.org/tps-commons/primary-source-connections-a-librarians-help?cid=60579

Chicago The Great Migration Civil Rights








mage not found

ps://sites.msudenver.edu/tpswesternregion/wp-content/uploads/sites/476/2021/11/tps\_logo-1.png

### **3D MAP VIEW OF 5420**



# Teaching Notes:

3D view of what is now at 5420



ttps://sites.msudenver.edu/tpswesternregion/wp-content/uploads/sites/476/2021/11/tps\_logo-1.png



Reference Link: Apple Maps






nage not found

ttps://sites.msudenver.edu/tpswesternregion/wp-content/uploads/sites/476/2021/11/tps\_logo-1.png

## **GOOGLE STREET VIEW OF 5450**



**Teaching Notes:** 

5450 in 1941:



## 'CELEBRATING THE BLACK HISTORY OF JACKSON PARK'



In honor of Black History Month, we're reflecting on Frederick Douglass' visit to Jackson Park during the World's Columbian Exposition in 1893. Jackson Park is preparing to repeat its historical role as a place of honor for America's black icons as the site of the future Obama Presidential Center. During Black History Month and every month, we are constantly reminded that we stand on the shoulders of those who came before us.

You can learn more about the future Obama Presidential Center by visiting obama.org/the-center'