

Digital Id: stereo 1s14780 //hdl.loc.gov/loc.pnp/stereo.1s14780

H. B. CO'S. [I.E., HUDSON'S BAY COMPANY'S] POST, FORT VANCOUVER, COLUMBIA RIVER - OFFICERS' MESS HOUSE AND QUARTERS, MAY 1860

s://sites.msudenver.edu/tpswesternregion/wp-content/uploads/sites/476/2021/11/tps_logo-1.png



traders and settlers? Named for British North American explorer George Vancouver, the fortress was a 19th-century fur-trading

Named for British North American explorer George Vancouver, the fortress was a 19th-century fur-trading post that was the headquarters of the Hudson's Bay Company's Columbia Department. There, trade goods from London were exchanged with American Indians for fur pelts.

What is Fort Vancouver today? How is it used?

Social Studies/History Fur Trading Fort Vancouver

Reference Link: http://www.loc.gov/item/2003663139/

Summary: Photograph shows view officers' quarters and other buildings at the Hudson's Bay Company's post at Fort Vancouver, on the Columbia River. Created / Published: 1860. Subject Headings: - British North American Boundary Commission--1860



s://sites.msudenver.edu/tpswesternregion/wp-content/uploads/sites/476/2021/11/tps_logo-1.png

ENTRANCE GARDEN AT FORT VANCOUVER, A U.S. NATIONAL HISTORIC SITE ALONG THE COLUMBIA RIVER IN VANCOUVER, WASHINGTON



Teaching Notes:

Contemporary view of the garden at the Visitor's entrance. The garden is maintained by volunteers.

Reference Link: http://www.loc.gov/item/2018699309/

Contributor Names: Highsmith, Carol M., 1946-, photographer

Created / Published: 2018-06-06.

Subject Headings: - United States--Washington (State)--Clark County--Vancouver

- America
- Fort Vancouver
- George Vancouver
- Hudson's Bay Company
- Fur trading

Genre: Digital photographs--Color--2010-2020

Notes: - Named for British North American explorer George Vancouver, the fortress was a 19th-century furtrading post that was the headquarters of the Hudson's Bay Company's Columbia Department. There, trade goods from London were exchanged with American Indians for fur pelts.

- Title, date and keywords based on information provided by the photographer.
- Purchase; Carol M. Highsmith Photography, Inc.; 2018; (DLC/PP-2016:103-13)
- Forms part of Carol M. Highsmith's America Project in the Carol M. Highsmith Archive.

- Credit line: Photographs in the Carol M. Highsmith Archive, Library of Congress, Prints and Photographs Division.

Repository: Library of Congress Prints and Photographs Division Washington, D.C. 20540 USA



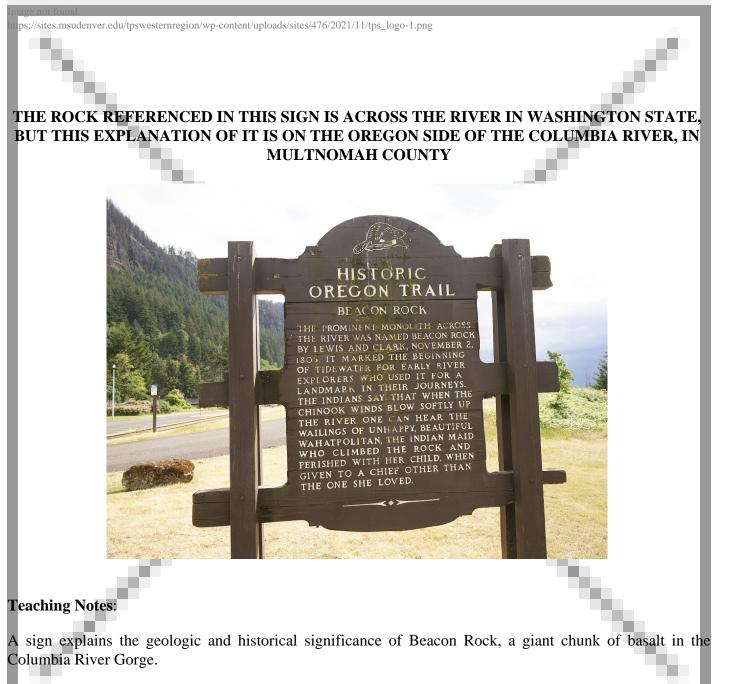


Photo of Beacon Rock National Park Service. Page includes geologic and historic information.

More information from the Columbia River Gorge web site

Beacon Rock

Reference Link: http://www.loc.gov/item/2018699542/

Contributor Names: Highsmith, Carol M., 1946-, photographer Created / Published: 2018-06-09. Subject Headings: United States, Oregon, Multhomsh County

Subject Headings: - United States--Oregon--Multnomah County

- America
- Oregon Trail
- Columbia River Gorge
- Oregon trail signs
- Beacon Rock sign

Signs

Genre: Digital photographs--Color--2010-2020

Notes: - Title, date and keywords based on information provided by the photographer.

- While Oregon and Washington were once part of a large U.S. territory, Oregon Trail's destination was, in fact, in what is now Oregon and marked at an end-of-the-trail site in Oregon City, near Portland. The sign is one of hundreds posted along the remnants of the famous westward trail.


- Purchase; Carol M. Highsmith Photography, Inc.; 2018; (DLC/PP-2016:103-12)

Forms part of Carol M. Highsmith's America Project in the Carol M. Highsmith Archive.

- Credit line: Photographs in the Carol M. Highsmith Archive, Library of Congress, Prints and Photographs Division.

Repository: Library of Congress Prints and Photographs Division Washington, D.C. 20540 USA https://hdl.loc.gov/loc.pnp/pp.print

Digital Id: highsm 51340 https://hdl.loc.gov/loc.pnp/highsm.51340




Reference Link: http://www.loc.gov/item/sanborn07319_006/

Created / Published: Sanborn Map Company, 1908 - May 1948 Notes: - 1908 - May 1948.

- 64.
- Warrenton.
- 001.

Repository: Library of Congress Geography and Map Division Washington, D.C. 20540-4650 USA Digital Id: http://hdl.loc.gov/loc.gmd/g4294am_g4294am_g073191948

THE 125-FOOT-TALL ASTORIA COLUMN, A TOWER OVERLOOKING THE MOUTH OF THE COLUMBIA RIVER FROM A HILL HIGH ABOVE ASTORIA, OREGON



Teaching Notes:

Examine the images on the column. What story do they tell?

Astoria Oregon

Reference Link: http://www.loc.gov/item/2018698851/

Contributor Names: Highsmith, Carol M., 1946-, photographer

Created / Published: 2018-05-21.

Subject Headings: - United States--Oregon--Astoria

- America
- Astoria Column
- Great Northern Railway
- John Jacob Astor

Genre: Digital photographs--Color--2010-2020

Notes: - Built 1926, the concrete and steel structure is covered with murals depicting voyages of discovery and settlement in the Pacific Northwest that led to the city's founding. Financed by the Great Northern

_

Railway and a great-grandson of fur-trade baron John Jacob Astor, the tower is patterned after the Trajan Column in Rome.

Title, date and keywords based on information provided by the photographer.

Purchase; Carol M. Highsmith Photography, Inc.; 2018; (DLC/PP-2016:103-12)

Forms part of Carol M. Highsmith's America Project in the Carol M. Highsmith Archive.

- Credit line: Photographs in the Carol M. Highsmith Archive, Library of Congress, Prints and Photographs Division.

Repository: Library of Congress Prints and Photographs Division Washington, D.C. 20540 USA https://hdl.loc.gov/loc.pnp/pp.print

Digital Id: highsm 50649 https://hdl.loc.gov/loc.pnp/highsm.50649

